

## Landmark Flood



#### **Overall Flood Risk**



The property is at a significant risk of River and Other flooding. Further assessment is recommended to understand the likely depth of flood waters. Please refer to the Professional Opinion and Recommendations section on page 1 of this report. To explore the risk further, please visit the online viewer.



#### **Insurability**

Despite the risk identified, flood insurance for most residential properties will remain available and affordable providing they are eligible for the Flood Re scheme. Please see details of eligibility at http://www.floodre.co.uk/homeowner/eligibility/. We recommend you obtain buildings and contents insurance terms before exchange of contracts.



#### **Flood Defences**

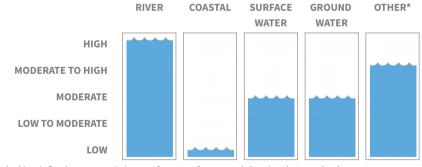
Are there existing river/coastal flood defences that have been identified and taken into account in our overall risk assessment?

Yes



#### **Individual Flood Risks**

The gauges below detail the level and type of individual flood risks at the property. If flood defences are present, the gauges presume these are operational.



 $<sup>^\</sup>star$  Includes historic flood events, proximity to surface water features and elevation above sea level



Report Reference: **235735619** 

National Grid Reference: **449590 196700** 

Customer Reference: Sample\_HCF

Report Date: **24 February 2020** 





#### **CONTACT DETAILS**

f you require any assistance please contact our customer support team on:

0844 844 9966

or by email at: helpdesk@landmark.co.uk





# Professional Opinion and Recommendations

Please see below our recommendations and next steps with regards to the property.



#### **Overall Flood Risk**



### **Professional Opinion**

Having reviewed the risk of flooding to the property, Landmark's environmental consultants consider the risk of flooding to be significant. Please note the following findings and recommendations:

- River Flooding
   The property is within an area that is at a high risk of River flooding. This is because there is the potential for flooding to occur fairly frequently or with depths that could result in significant impact.
- Surface Water Flooding
   The property is within an area that is at a moderate risk of Surface Water flooding. This is either because there is the potential for flooding to occur with moderate frequency, or because the predicted depth of potential flooding at the property is likely to be shallow and insufficient to cause a significant issue.
- 3. Groundwater Flooding

  The property is within an area that is at a moderate risk of Groundwater flooding. This is either because there is the potential for flooding to occur with moderate frequency, or because the predicted depth of potential flooding at the property is likely to be shallow and insufficient to cause a significant issue.
- 4. Other Flooding
  - A water feature has been identified at the property. This does not present an immediate risk, however it may require frequent upkeep and maintenance.
  - A flood event has been recorded at the property, which occurred in 1947. We recommend sending enquiries to the vendor to find out the extent and impact of this event.

We have also found a moderate risk of Surface Water and Groundwater flooding, you can investigate this further using the online viewer.

#### Flood Defences

River/coastal flood defences have been identified and considered as part of Landmark's overall risk of flooding. However, please be aware that if the defences fail, are absent or over-topped the risk of river/coastal flooding to the property would be a high risk.

#### Recommendations

- Landmark recommend carrying out a follow on report to understand the expected depth of flood waters at
  the property, as well as the protection level of any defences found to benefit the property. Understanding the
  likely depths of flooding is important as it will both help to reassess the risk and identify what the most
  practical approach is to protect the property. The required follow on report, a Flood Solutions Consult, will
  cost £99 + VAT.
- 2. If your property is a new build, flood risk will likely have been investigated in more detail as part of the planning process. In addition, if your property has recently flooded we may need to take a different approach to address the risk. Please call us for more details.
- 3. You should ask the seller and other nearby residents whether or not flooding has occurred in the area previously. If it has, what was the impact and where were the affected areas.
- 4. As a high risk of flooding has been identified, Landmark recommend the property purchaser/owner explores the online viewer to understand the risks further.

#### Insurance

Despite the risk identified, flood insurance for most residential properties will remain available and affordable providing they are eligible for the Flood Re scheme. Please see details of eligibility at

# Professional Opinion and Recommendations

http://www.floodre.co.uk/homeowner/eligibility/. We recommend you obtain buildings and contents insurance terms before exchange of contracts.

#### Flood Risk

Flood risk is based on probability; to understand more about flood and the information reviewed, including flood protection measures, please explore the flood section of this report or visit the 'Know Your Flood Risk' website at: www.knowyourfloodrisk.co.uk.

#### Useful Information:

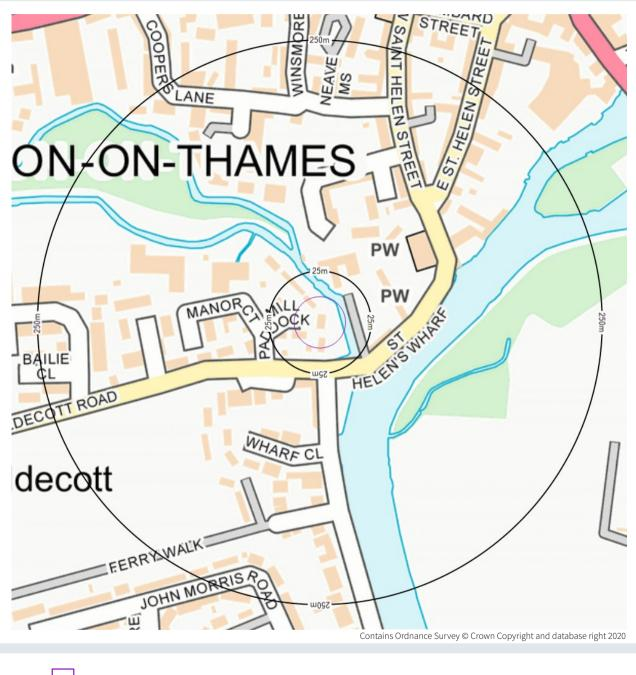
No physical site inspection has been carried out or is proposed. This report highlights only the information which we have determined should be drawn to your attention however, other risks may be present. To review the complete information and for a full list of the data used for this report, please see the Useful Information section on the online viewer. Available at https://landmarkflood.co.uk/?guid=d042c3d5-1f6c-4712-8363-a1568760ec8a.

### Next Steps:

If you require any assistance, please contact our customer service team **0844 844 9966** or **helpdesk@landmark.co.uk** 

# **Property Location**





# Property Purchaser Guide



### Understanding this report

The purpose of this report is to provide a professional opinion on the likelihood of flooding at the property. The front page provides an overall assessment, an indication of the availability of insurance, as well as a flood gauge which is broken down into River, Coastal, Surface, Groundwater and Other flood risks to help visualise the potential flood risks. Within the report, we provide recommendations and further detail of any risk requiring further attention.

#### Overall Flood Risk

The overall flood risk is an assessment of all the flood data which has been analysed. It may differ from the individual risks on the flood gauge as we consider the overall risk to the property.

#### Risk Rating

Landmark Information Group provide one of three possible responses for the Overall Flood Risk at the property. These are:

**Passed**: this means no risk of flooding has been identified.

Passed moderate: this means that while potential flood risks have been found, these are not considered significant or frequent enough for a Further Action to be issued. The property purchaser should refer to the online viewer to explore these potential issues further.

**Further Action**: this means a significant risk of flooding at the property has been identified. Further assessment will be required.

#### Insurability

Based on the data assessed within this report, an indication of whether buildings insurance is likely to be available and affordable is provided.

#### Flood Defences

If river/coastal flood defences are known to be present, these are assumed to be operational and are taken into consideration in our Overall Flood Risk analysis.

#### Individual Flood Risks

These enable you to easily identify your level of risk from the various causes of flooding. However, a residual risk of flooding may be present if flood defences fail. We therefore, provide on the Professional Opinion and Recommendation

page the level of risk should any defences identified fail. It is important to note that flood defences do not usually protect the site against groundwater or surface water.

#### Flooding Types

There are several types of flooding taken into account when making our overall opinion. These are explained below. Where a risk is found, this is shown on the front page and further details are provided within the body of the report.

#### **River Flooding**

River flooding occurs when rivers and streams are unable to carry away floodwaters within their usual drainage channels. River flooding can cause widespread and extensive damage because of the sheer volume of water.

#### **Coastal Flooding**

Coastal flooding results from a combination of high tides, low lying land and sometimes stormy conditions. Coastal flooding can cause widespread and extensive damage because of the sheer volume of water.

#### **Surface Water Flooding**

Surface water flooding is common during prolonged or exceptionally heavy downpours, when rainwater does not drain away into the normal drainage systems or soak away into the ground.

#### **Ground Water Flooding**

Groundwater flooding generally occurs during long and intense rainfall when underground water levels rise above surface level. Groundwater flooding may last for weeks or several months.

#### Other Flooding

We analyse any historic flood events records, the proximity of the property to surface water features and the elevation of the property above sea level to enhance our overall analysis of the property.

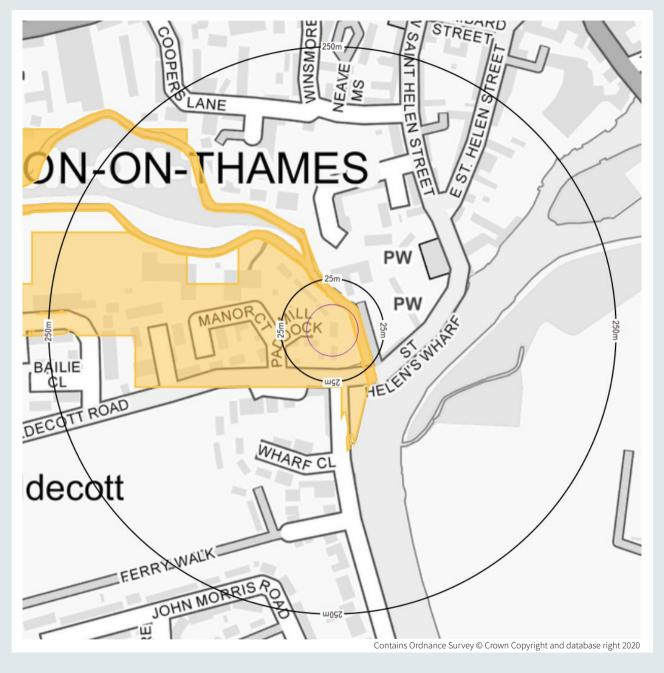
## Next Steps:

If you require any assistance, please contact our customer service team 0844 844 9966 or helpdesk@landmark.co.uk.

# River Flooding



The map below shows the location of potential river flood risks that may affect the property. We detail the information we believe requires your further attention in the table on the following page and also on the Professional Opinion and Recommendations page. If you wish to explore these features and the surrounding area further, please visit the online viewer.





# River Flooding



### **River Flooding**

We have highlighted below potential flood risks at or around the property. Please see the Professional Opinion and Recommendations page for further information and next steps guidance.

Details	Distance	Contact	
Risk of Flooding From Rivers and Sea (RoFRS)			
Data Provider: Environment Agency	On Site	1	

#### What does this mean?

• **RoFRS:** The Environment Agency (if in Wales National Resource Wales) have carried out a national flood likelihood analysis, using local expertise, to predict the chance of flooding taking into consideration flood defences present. A risk rating is then given to each area. Please see Landmark's Overall Flood Risk result to understand the expected impact on the property.



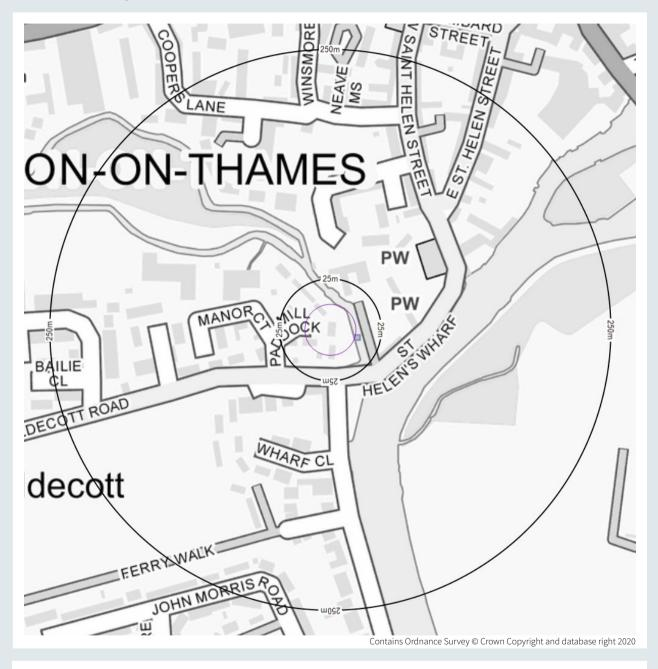
### **Further Information**

Please visit the online viewer to understand more about river & coastal flood risks at and around the property and the data used in this analysis.

# Surface Water Flooding



The map below shows the location of surface water flood risks that may affect the property. We detail the information we believe requires your further attention in the table on the following page and also on the Professional Opinion and Recommendations page. If you wish to explore these features and the surrounding area further, please visit the online viewer.



#### Surface Water Flooding

Surface Water greater than 1m on site (return period: 1/75)

Surface Water 0.3m - 1m on site (return period: 1/75)

Surface Water greater than 1m on site (return period: 1/200)



# Surface Water Flooding



### **Surface Water Flooding**

We have highlighted below flood risks at or around the property. Please see the Professional Opinion and Recommendations page for further information and next steps guidance.

Details	Distance	Contact
Surface Water Flooding Return Period: 1 in 75		
<b>Depth of flood water:</b> Greater than 0.3m and Less than or equal to 1.0m <b>Data Provider:</b> JBA Risk Management Limited	On Site	2

Flood data provided by JBA Risk Management Limited. © Copyright JBA Risk Management Limited 2008-2020

#### What does this mean?

• Surface Water Flooding Return Period: 1 in 75: This area is at risk of flooding in a 1:75 year rainfall event (an event that has a 1 in 75 chance of happening in any given year). It is expected that in this event a large amount of rainfall would overwhelm the drainage systems or be unable to soak away into the ground immediately, and would therefore gather at the areas shown on the map. The depth information above will help you understand how severe any resulting flood might be. If your property/site is within this area we would recommend you consider further investigations to clarify the impact of any flooding.



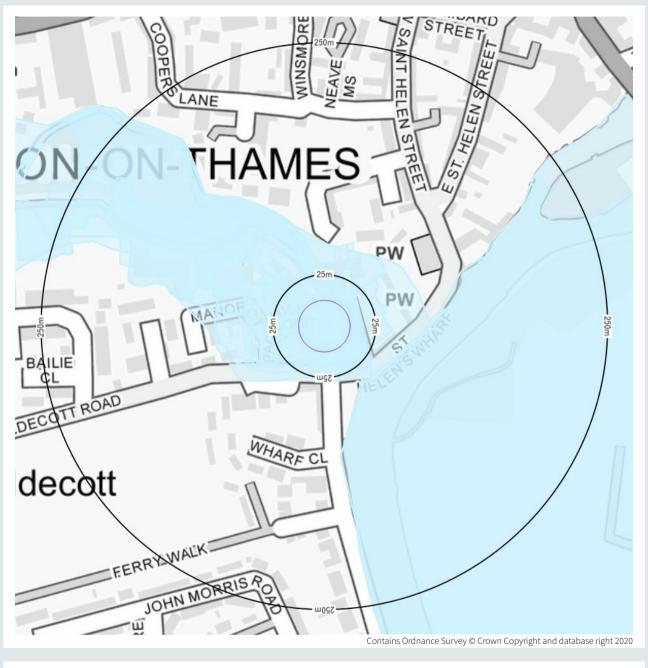
#### **Further Information**


Please visit the online viewer to understand more about river & coastal flood risks at and around the property and the data used in this analysis.

# Other Flooding



The map below shows the location of other flood risks that may affect the property. We detail the information we believe requires your further attention in the table on the following page and also on the Professional Opinion and Recommendations page. If you wish to explore these features and the surrounding area further, please visit the online viewer.





# Other Flooding



### **Other Flood Risks**

We have highlighted below potential flood risks at or around the property. Please see the Professional Opinion and Recommendations page for further information and next steps guidance.

Details	Distance	Contact
Historic Flood Events		
Flood Event Type: Historic Flood Event - Fluvial Flood Start Date: 1947-01-01 Flood End Date: 1947-12-12 Flood Source: Main River Flood Cause: Channel Capacity Exceeded (no raised defences) Data Provider: Environment Agency	On Site	1
Flood Event Type: Historic Flood Event - Fluvial Flood Start Date: 1979-01-01 Flood End Date: 1979-12-12 Flood Source: Main River Flood Cause: Channel Capacity Exceeded (no raised defences) Data Provider: Environment Agency	On Site	1
Flood Event Type: Historic Flood Event - Fluvial Flood Start Date: 1977-01-01 Flood End Date: 1977-12-12 Flood Source: Main River Flood Cause: Channel Capacity Exceeded (no raised defences) Data Provider: Environment Agency	On Site	1
Flood Event Type: Historic Flood Event - Fluvial Flood Start Date: 2002-12-23 Flood End Date: 2003-01-12 Flood Source: Main River Flood Cause: Channel Capacity Exceeded (no raised defences) Data Provider: Environment Agency	On Site	1
Flood Event Type: Historic Flood Event - Fluvial Flood Start Date: 2007-07-19 Flood End Date: 2007-07-29 Flood Source: Main River Flood Cause: Channel Capacity Exceeded (no raised defences) Data Provider: Environment Agency	On Site	1

### What does this mean?

• **Historic Flood Event:** The Environment Agency (if in Wales National Resource Wales) hold a record of a previous flood event at this location; the details of which are listed above. If the area benefits from a flood defence, this may reduce the likelihood or impact of flooding. Please see Landmark's Overall Flood Risk result to understand if any historic flood events are expected to impact the property.

# Other Flooding



## Further Information

Please visit the online viewer to understand more about river & coastal flood risks at and around the property and the data used in this analysis.

# Understanding Flood Risk

It is important to understand that flooding can happen anywhere, even if you don't live near to a watercourse or the sea. This is because in periods of very heavy rainfall, water can collect in many places where there may be a dip in the ground or a barrier blocking the water's path. Severe rainfall events can also lead to water rising from under the ground as the ground becomes saturated and water is unable to drain away naturally.

The impacts of flooding are not just financial as flooding can also devastate lives, causing both severe disruption at the time as well as continued disturbance through the drying out period in the months that follow. Therefore, it is important to consider any potential flood risk when purchasing a property.

Insurance may be expensive or difficult to obtain if your home is at risk, so it is vital to understand the risk of flooding of your home or before purchasing a property.

#### How is the Overall Flood Risk Calculated?



**Impact:** We consider the expected depths of flooding at your house. Low depths, for example, 10cm, are unlikely to put people at risk but water damage to buildings and contents may be significant without any flood protection. High water depths, for example 1m, may severely threaten the safety of people and may cause extensive damage to buildings. It may be dangerous to keep deep floods out of a building because of the large weight of water pressing against the wall.



**Likelihood:** Flood risk is based on probability and different approaches to flood protection may be needed depending upon how likely flooding is expected. A common way of expressing how likely a flood event is to occur is 'return period'. For example, a 1:100 year event has a 1% likelihood of occurring in any given year, whereas a 1:200 year event has a 0.5% likelihood of occurring in any given year. The 1:200 event would be expected to result in a greater extent of flooding than the 1:100 event, as it would be more severe, but the likelihood of it occurring is lower.



## Flood Protection Measures

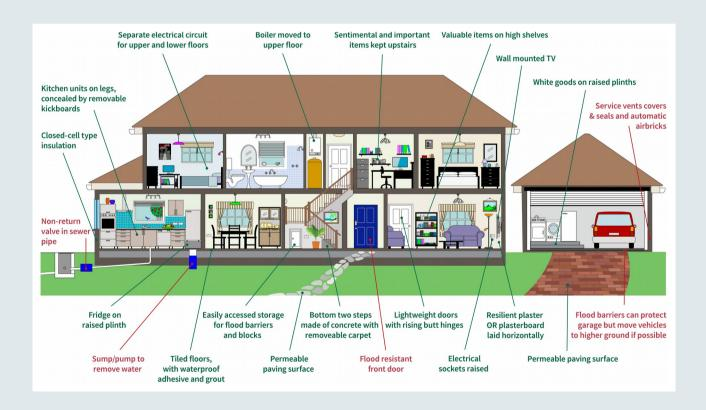
Flooding can usually be managed by the installation of flood protection measures, either on or within the building or across the property. Flood protection measures can be divided into two categories; flood resistance and flood resilience.

Flood resistance measures: physical barriers designed to keep water out of your house, such as flood doors, air brick covers and non-return valves. Temporary flood resistance products are those that need deploying (fitting or activating) prior to flooding arriving, whereas permanent flood resistance products do not need activating.

Flood Resilience measures: these reduce flood damage in situations where water is allowed to enter, such as raising electrical sockets, the use of resilient plaster.

The flood source, likely depths and property design and age will inform the best choice of permanent resistance, temporary resistance or resilience. Other factors will play a part in the decision making process, such as cost, visual impact, ease of deployment and product performance. The best answer for your home will most likely involve a combination of products.

Please refer to the Know Your Flood Risk website for further information and suppliers of protection and resilience measures: <a href="https://www.knowyourfloodrisk.co.uk/flood-advice-guidance">www.knowyourfloodrisk.co.uk/flood-advice-guidance</a>.



## Flood Action Plan

Preparing a Flood Action Plan will help ensure the safety of everyone, minimise the disruption that you may suffer and reduce damage to important items. The flood plan should comprise of a simple check list for you to follow should a flood event be expected. You can create your own personal Flood Action Plan by visiting the Environment Agency website at www.gov.uk/prepare-for-flooding/future-flooding. Alternatively, visit your Local Authority's website.

A Flood Action Plan should include:

- Contact numbers for utility providers (gas, electricity, water), insurance providers, local authority and other important contacts family, friends etc;
- A list of important items that you can move upstairs or to a safe place before an event (pets, cars, electrical equipment, heirlooms, furniture);
- Where the utility shut off points are and how to operate them;
- What Property Level Protection measures to install and where;
- Where the emergency flood kit is and what it should comprise of;
- Practical advice on appropriate actions to do during a flood (store as much drinkable water as possible, block sinks and toilets, tune into your local radio station for updates);
- Practical advice on appropriate actions after a flood has occurred (take photo's and videos of damage, contact insurance providers, contact utilities to check that central heating, water and electrics are working fine).

## Flood Action Groups

As well as protecting your property and preparing yourself for a flood, as a local community you can set up a flood action group. Flood action groups across England and Wales are proving to be very successful ways in raising awareness and engaging communities in responding to flood risk. This is done through engagement, increasing resource, applying for grant schemes and working in partnership with relevant Agencies and Authorities. The advice, support and assistance provided by Agencies and Authorities can be helped by local knowledge to better help reduce or mitigate flood risk. For guidance on how to create a flood action group in your community please visit the National Flood Forum's website at <a href="https://www.nationalfloodforum.org.uk/flood-risk-community-groups/how-to-form-a-flood-action-group">www.nationalfloodforum.org.uk/flood-risk-community-groups/how-to-form-a-flood-action-group</a>.



# **FLOOD**RE

At the start of April 2016 the flood insurance market changed. Flood RE opened for business, allowing many flood risk prone residential properties access to affordable flood insurance. All other properties (including most leasehold homes and all commercial property) are exposed to a fully risk-based flood insurance market, perhaps for the first time.

It is therefore important to understand in advance of exchanging contracts whether that property has a flood risk, which is likely to make insurance more expensive, or even impossible to obtain.

Such insurance implications may make getting a mortgage more difficult, which may jeopardise the proposed transaction. Alternatively, the cost implications of dealing with the potential flooding may lead to the property price being discounted.

#### So what is Flood RE?

Flood RE is a scheme developed by the insurance industry with the approval of Government. It is an independent organisation and is neither run by nor funded by Government (though it does report to Parliament on the way the scheme is working). The Flood RE scheme is designed to ensure that affordable flood cover remains available to most residential homes for a 25 year period and to soften the transition to fully risk-reflective pricing.

Flood RE also hopes to encourage competition between insurers to offer better terms for flood insurance. Insurers who write flood risk business in the UK must be members of Flood RE. They can then choose whether or not to cede to Flood RE the flood part of home insurance policies (buildings or contents) bought by their customers. Each insurer is free to set the benchmarks at which it will offer flood insurance itself, or cede the business to Flood RE, or perhaps refuse to offer flood cover at all. So there will be variations in the level of flood risk to the property which will result in Flood RE's involvement. Flood RE offers the insurer who cedes the business both capped premiums (set by reference to the property Council Tax band) and capped excess for the cover. Both will rise over the lifetime of the scheme, with the capped premiums rising in line with CPI. Flood RE will deal only with the insurer, not with the insured.

#### See www.floodre.co.uk



## **Useful Information**

## The Purpose and Scope of the Report

The Landmark Flood report is a desktop flood risk screening report, designed to satisfy the concerns raised by the Law Society Practice Note and to enable home buyers and property professionals to assess the risk of flooding at residential sites. It examines two key areas: (1) the overall risk of flooding at a site taking into account any flood defences present (where these are identified within the vicinity of the property and based on the presence of flood defences registered by The Environment Agency). It should be noted that a residual risk of flooding may remain if such defences were to fail owing to extreme weather conditions, over-topping or poor maintenance. In addition, it should be noted that flood defences do not generally offer protection against groundwater or surface water flooding (2) how flood risk affects the availability of insurance for a site. Where no flood defences are present in the vicinity of the property the overall risk rating provides a worst case scenario which may be alleviated by smaller scale local flood defences or recently constructed flood defences not currently registered by The Environment Agency.

Where several flood risks have been identified, the report highlights the most risky and details the information Landmark consider should be drawn to your attention as part of the conveyancing transaction. However, other flood risks may be present. A home buyer may wish to review the complete information at and around the property using the online viewer.

The Landmark Flood report is a general purpose indicative screening tool, and is intended to provide a useful initial analysis for a residential conveyancing transaction. It does not provide an alternative to a property specific assessment, such as the Flood Solutions Consult Report, which should be used when this report suggests 'Further Action'.

#### The Individual Flood Risks

The individual flood risk gauges on the front page highlight the individual river, coastal, surface water, ground water and other types of flooding risk at the property, taking into consideration any flood defences found. These risks are used to determine the overall flood risk to the property. The individual flood risks are demonstrated in the gauges as follows:

High Moderate To High	Landmark consider the individual flood risk to be significant. This is because there is a potential flood risk that would be likely to occur fairly frequently or the predicted depth of any flood event would result in significant impact and/or there is a flood water storage area on property and/or there is information to suggest a flood has happened in the past. It is recommended that you refer to the Overall Flood Risk and take note of the Professional Opinion and Recommendations as further action will be required.
Moderate	Landmark consider the individual flood risk to be moderate. This is either because of a potential flood that is likely to occur with moderate frequency, or because the predicted depth of potential flooding at the property is likely to be shallow and insufficient to cause a significant issue. It is recommended that you check the Overall Flood Risk result and refer to the Professional Opinion and Recommendations for guidance and next steps.
Low To Moderate	This describes areas that Landmark Information Group consider are at low to moderate risk flooding. These are areas where we have found some indication of potential flood risk, however any resulting flooding would be expected to be infrequent, or have a low predicted depth. It is recommended that you check the Overall Flood Risk to the property as this may differ from the individual flood risks.
Low	This describes areas that Landmark Information Group consider are at minimal or no risk of flooding. These are areas where there may be some indications of potential flood risk, however any flooding would be expected to be very infrequent, or have a very low predicted depth. It is recommended that you check the Overall Flood Risk to the property as this may differ from the individual flood risks.

## **Useful Information**

#### Limitations and Terms & Conditions

This report has been published by Landmark Information Group Limited ("Landmark") and is supplied subject to our Terms and Conditions of Business, which can be found at www.landmarkinfo.co.uk/Terms/Show/515. It has been prepared on the understanding that it is to be used for an individual residential property transaction and should not be used or relied upon in a commercial property transaction. This report is neither a guarantee of the physical condition of the subject property nor a substitute for any physical investigation or inspection. Whilst every effort is made to ensure the details in the report are correct, Landmark cannot guarantee the accuracy or completeness of such information or data, nor identify all the factors that may be relevant. If you are a private individual using this report Landmark recommends that you discuss its contents in full with your professional advisor.

#### Copyright Statement

The data supplied for this Homecheck Flood Report falls under the following copyrights: © Environment Agency and database right 2020; Contains Natural Resources Wales information © Natural Resources Wales and Database Right. All rights Reserved. Some features of this information are based on digital spatial data licensed from the Centre for Ecology & Hydrology © NERC (CEH). Defra, Met Office and DARD Rivers Agency © Crown copyright. © Cranfield University. © James Hutton Institute. Contains OS data © Crown copyright and database right 2020. Land & Property Services © Crown copyright and database right; Flood data provided by JBA Risk Management Limited. © Copyright JBA Risk Management Limited 2008-2020; © GeoSmart Information Ltd; Ordnance Survey © Crown copyright and/or Database Right. All rights reserved. Licence 100022432.

#### Landmark works in association with:













## **Useful Contacts**

Please see below the contact details of the suppliers referred to within this report. For all queries please contact:

**Landmark Information Group** 

Imperium Imperial Way Reading RG2 0TD If you require assistance please contact our customer services team on:

0844 844 9966

Or by email at:

helpdesk@landmark.co.uk

Contact	Name	Address	Contact Details
1	Environment Agency, National Customer Contact Centre (NCCC)	PO Box 544 Templeborough S60 1BY	T: 03708 506 506 E: enquiries@environmentagency.gov.uk
2	Landmark Information Group Limited	Imperium Imperial Way Berkshire RG2 0TD	T: 0844 844 9966 E: helpdesk@landmark.co.uk W: www.landmark.co.uk

Please note that if you choose to contact any of the above organisations, they may have a charging policy in place for enquiries.

### Consumer Protection





#### Important Consumer Protection Information

This search has been produced by Landmark Information Group Ltd, Imperium, Imperial Way, Reading, Berkshire, RG2 0TD.

Tel: 0844 844 9966 Fax: 0844 844 9980

Email: helpdesk@landmark.co.uk

Landmark adheres to the Conveyancing Information Executive (CIE) standards.

#### The Standards:

- Conveyancing Information Executive Members shall act in a professional and honest manner at all times in line with the Conveyancing Information Executive Standards and carry out the delivery of the Search with integrity and due care and skill.
- Compliance with the Conveyancing Information Executive Standards will be a condition within the Conveyancing Information Executive Member's Terms and Conditions.
- Conveyancing Information Executive Members will promote the benefits of and deliver the Search to the agreed standards and in the best interests of the customer and associated parties.
- The standards can be seen here: http://www.conveyinfoexec.com

#### Complaints

If you have a query or complaint about your search, you should raise it directly with the search firm, and if appropriate ask for any complaint to be considered under their formal internal complaints procedure. If you remain dissatisfied with the firm's final response, after your complaint has been formally considered, or if the firm has exceeded the response timescales, you may refer your complaint for consideration under The Property Ombudsman scheme (TPOs). The Ombudsman can award up to £5,000 to you if the Ombudsman finds that you have suffered actual financial loss and/or aggravation, distress or inconvenience as a result of your search provider failing to keep to the Standards.

Please note that all queries or complaints regarding your search should be directed to your search provider in the first instance, not to TPOs.

TPOs Contact Details:

The Property Ombudsman scheme Milford House 43-55 Milford Street Salisbury Wiltshire SP1 2BP

Tel: 01722 333306 Fax: 01722 332296

Website <u>www.tpos.co.uk</u> Email: <u>admin@tpos.co.uk</u>

## Consumer Protection





#### Landmark Complaints Procedure

If you want to make a complaint to Landmark, we will:

- Acknowledge it within 5 working days of receipt
- Normally deal with it fully and provide a final response, in writing, within 20 working days of receipt
- Keep you informed by letter, telephone or e-mail, as you prefer, if we need more time
- Provide a final response, in writing, at the latest within 40 working days of receipt
- Liaise, at your request, with anyone acting formally on your behalf

Complaints should be sent to:

Customer Relationships Manager Landmark Information Imperium Imperial Way Reading RG2 0TD

Tel: 0844 844 9966

Email: helpdesk@landmark.co.uk

Fax: 0844 844 9980

If you are not satisfied with our final response, or if we exceed the response timescales, you may refer the complaint to The Property Ombudsman Scheme (TPOs):

Tel: 01722 333306

Email: admin@tpos.co.uk

We will co-operate fully with the Ombudsman during an investigation and comply with his final decision.